

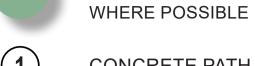
## **LEGEND**

## **EXISTING SITE CONDITIONS AND** FEATURES - TO BE RETAINED

RESERVE PROPERTY BOUNDARY



**EXISTING TREES** TO BE RETAINED AND PROTECTED



CONCRETE PATH NETWORK



SKATE PARK

INFORMAL CAR PARK

LITTLE RIVER RAILWAY STATION APPROXIMATELY 100M NORTH OF SITE

LITTLE RIVER PRIMARY SCHOOL LOCATED ACROSS ROTHWELL ROAD

SHELTER WITH BARBEQUE AND PICNIC SETTING

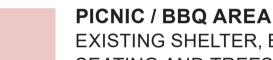
PICNIC SETTING

BENCH SEATS

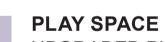
DRINKING FOUNTAIN

## PROPOSED WORKS

EXTENT OF WORKS / UPGRADE



EXISTING SHELTER, BBQ, BIN, SEATING AND TREES TO BE RETAINED. PROPOSED ELEMENTS MAY INCLUDE PAVING, FURNITURE, GRASS AND PLANTING - AS NECESSARY TO INTEGRATE THE AREA WITH THE PROPOSED PLAY SPACE.



UPGRADED PLAY SPACE COMPRISING TRADITIONAL AND NATURAL PLAY SURFACES AND ELEMENTS. EXISTING TREES TO BE INCORPORATED INTO THE DESIGN WHERE POSSIBLE, ALONG WITH ADDITIONAL TREES, PLANTING AND GRASS AREAS.



TO BE REBUILT. VEHICULAR BARRIERS TO BE CONSIDERED - POTENTIALLY INCLUDING PLANTING TO THE EAST AND SOUTH INTERFACES.

**NOTE:** PROPOSED WORKS ARE LIMITED TO THESE 3 HIGHLIGHTED AREAS. THE REST OF THE RESERVE (SKATE PARK, PATHS, OPEN SPACE ETC) IS NOT PART OF THIS PROJECT / UPGRADE.

Scale 1:250 @ A1 / 1:500 @ A3

Date **31.07.2020** 

Dwg No. SK01

Revision A

Possy Newland Reserve - Little River LANDSCAPE LAYOUT PLAN

